

Staff Report

TO: Board of Directors

FROM: Doug Roderick, P.E., Engineering Manager

DATE: March 9, 2022

SUBJECT: Quitclaim – Lincoln Meadows Subdivision (Project #2429)

_____ ENGINEERING

RECOMMENDATION:

Approve the quitclaim deed for easement of a portion of the Lincoln Canal and authorize the General Manager to sign the quitclaim deed.

BACKGROUND:

The Board approved a Conveyance Agreement with KB Home Sacramento, Inc. on February 19, 2020. The scope of work in the Conveyance Agreement included relocating and encasing a section of the Lincoln Canal to accommodate the new subdivision in the City of Lincoln. The new encasement has been completed and is in service. The existing canal has been regraded, and streets and building pads have been constructed within the existing canal footprint. As such, easement for the existing canal is no longer needed.

Once the final easement documents are completed for the new facility, the quitclaim deed can be signed. Staff is recommending that the Board approve the quitclaim deed and authorize the General Manager to sign the deed once all remaining items are completed.

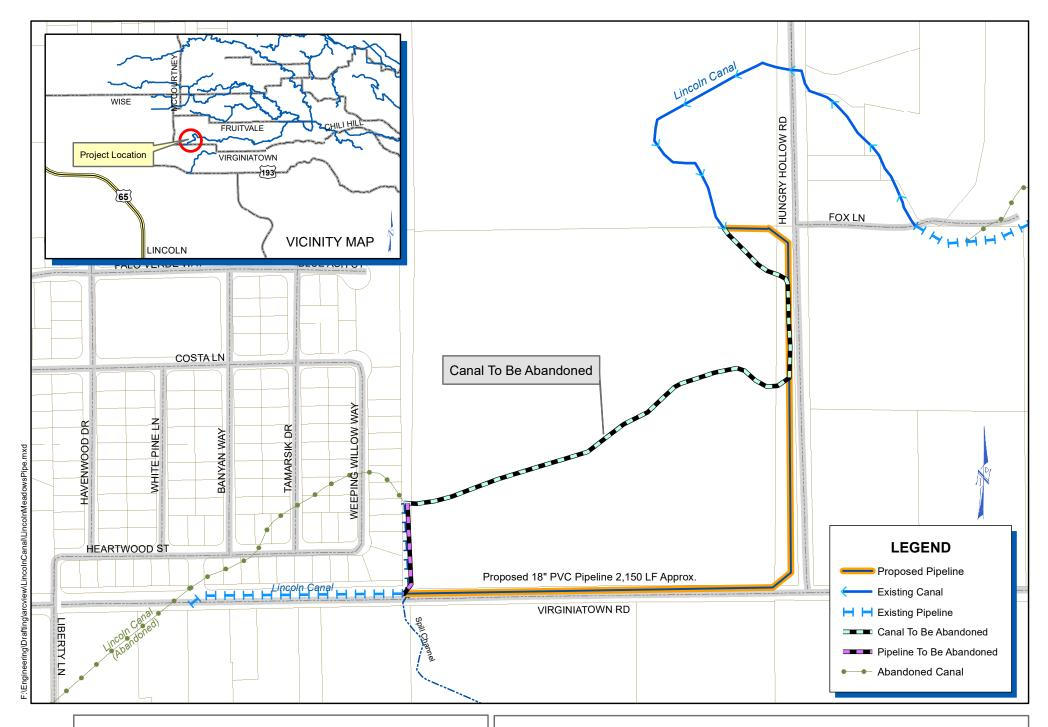
BUDGETARY IMPACT:

None

DR

Attachments: (3)

- Map of Project
 - Quitclaim Deed
 - Original Easement Deed





NEVADA IRRIGATION DISTRICT

NEVADA COUNTY -- PLACER COUNTY GRASS VALLEY, CALIFORNIA

LINCOLN CANAL ENCASEMENT & REALIGNMENT - LINCOLN MEADOWS

Drawn By: D. HUNT

Date: 2/19/2020

Scale: 1" = 350' @ 8-1/2x11

Sheet: 1 of 1

RECORDING REQUESTED BY:	
WHEN RECORDED MAIL TO:	
Placer County APN:021-231-018	SPACE ABOVE THIS LINE FOR RECORDER'S USE

Project: 2429 – Lincoln Canal (Encasement) – Lincoln Meadows-KB Homes

EASEMENT QUITCLAIM DEED

FOR A VALUABLE CONSIDERATION, receipt of which is hereby acknowledged the **NEVADA IRRIGATION DISTRICT**, an irrigation district duly organized and existing under and by virtue of the laws of the State of California does hereby remise, release and forever Quitclaim to

KB HOME SACRAMENTO INC., A CALIFORNIA CORPORATION,

all right, title, and interest in and to the certain NID Easement described in the document recorded on February 7, 1947 in Book 493 of Official Records at page 405, Records of Placer County, situated within the parcel of land described in Document Number 2019-0062037, Records of Placer County.

CERTIFICATION BY NEVADA IRRIGATION DISTRICT

This is to certify that the Quitclaim of interest conveyed by this document is hereby executed by the undersigned on behalf of the Board of Directors of the Nevada Irrigation District, pursuant to authority conferred by action of said Board on March 09, 2022.

Date:			

1111

Know all men by these presents:

That for and in consideration of the sum of One (\$1.00) Dollar lawful money of the United States, and other valuable consideration paid to the undersigned by NEVADA IRRIGATION DISTRICT, an irrigation district duly organized and existing under and by virtue of the laws of the State of California, receipt of said consideration being hereby acknowledged, the undersigned do........ hereby grant unto the said Nevada Irrigation District, a perpetual easement or right of way for the purpose of constructing, maintaining and operating

a conduit and/or canal and/or pipeline as the same crosses, or shall hereafter be constructed to cross over, across and/or under that portion of real property of the undersigned, or either thereof, traversed by the right of way hereinafter particularly described,

All that portion of the northeast quarter of the South East Quarter of Section 11, Township 12 North, Range 6 East, Mount Diablo Base and Meridian, title to which is now vested in the undersigned and which lies $12\frac{1}{2}$ feet each side of a center line, which center line is particularly described as follows:

Beginning at a point in the east and west center line of Section 11, Township 12 North, Range 6 East, M. D. B. & M., which point of beginning lies 169 feet west of the east quarter corner of said Section 11; thence, in a southeasterly direction across the northeast corner of the northeast quarter of the South East Quarter of said Section 11 and the northwest quarter of the South West Quarter of Section 12 of said township and range a distance of 343 feet, more or less, to a point which lies 12.5 feet west of the west margin of the Lincoln-Fruitvale county road and 196 feet south of the east and west center line of said Section 12; thence, running south parallel to the west margin of said county road a distance of 367 feet, more or less; thence, running in a southwesterly direction in the northwest quarter of the South West Quarter of said Section 12 and the northeast quarter of the South East Quarter of said Section 11, a distance of 1438 feet, more or less, to a terminal point in the west line of the northeast quarter of the South East Quarter of said Section 11, which terminal point lies 330 feet north of the south line of the northeast quarter of the South East Quarter of said Section 11.

Containing 1.3 acres, more or less.

It is expressly provided and agreed that the Nevada Irrigation District shall, as a condition of this grant, construct, install and maintain not more than two bridges or culverts, over or within the right of way hereby granted, of sufficient width and strength to carry equipment normally used in the maintenance and/or operation of the property of the grantor from which the right of way hereby granted is severed. Such bridges or culverts shall be installed by the District upon demand of grantor and at such places along such right of way as grantor real elect.

SEE REVERSE FOR ADOIT/O	
hands and seals this 18th day of January SUBSCRIBING WITNESS:	Hallock.

District of the right of way hereby granted shall not damage, interfere, or prevent mining operations on said right of way anc/or the property of the grantor from which said right of way is severed. The Nevada Irrigation District shall, as is made necessary by such mining operations, move, alter, or replace with other type of conduit, the conduit occupying the right of way bereby granted; provided, however, that when such mining operations make necessary a change of location of said conduit, the grantor shall provide right of way for a suitable alternate location.


STATE OF CALIFORNIA COUNTY OF Ss.

On this day of A. D. 19 hefore me,

a Notary Public in and for said County and State
personally appeared a state of the st

(hereinafter referred to as witness), known to me to be the person whose name is subscribed to the within instrument as a witness thereto, who, being by me first duly sworn, deposes and says: That he resides in the County of personally known to him, sign, seal, and deliver the within instrument; that the said grantor duly acknowledged in the presence of said Affiant that he executed the within instrument and that he, the said Affiant thereupon, and at the request of said grantor, subscribed his name as a witness thereto.

Notary Public in and for the County and State



Secretary of Nevada Irrigation District

35-16

NEVADA IRRIGATION DISTRICT

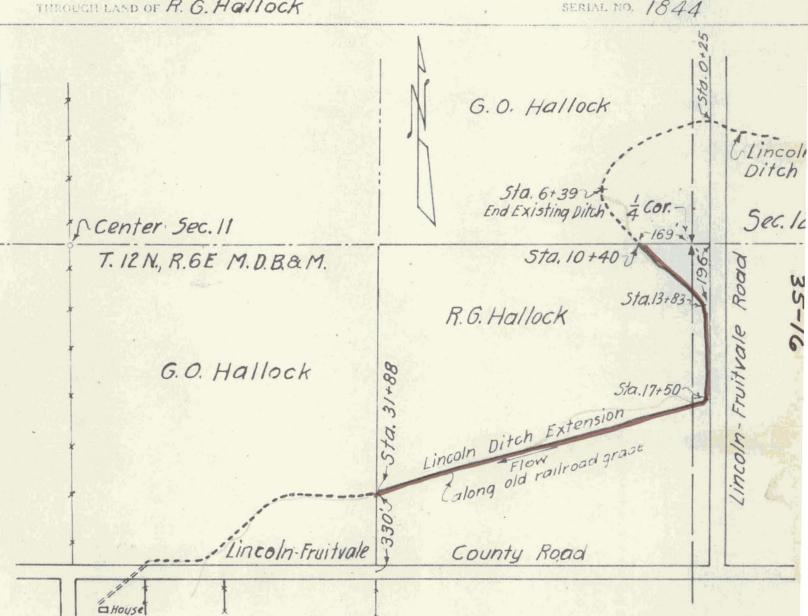
NEVADA COUNTY, CALIFORNIA

RIGHT OF WAY PLAT

FIELD BOOK 4090 SURVEY FOR Lincoln Ditch Extension THROUGH LAND OF R. G. Hallock

DATE March 1943 SCALE /" = 400'

SERIAL NO. 1844



RIGHT OF MAY FOR A COMMUNITY THROUGH PROPERTY OF A. G. HALLOCK IN E. OF SECTION 11, TOWNSHIP 12 NORTH, BANGE 6 EAST, M.D.B.&M.

frient of way for the purpose of constructing and maintaining a conduit for the purpose of conducting water along said right of way, of the uniform width of twenty-five (2b) feet, the center line of said right of way being particularly described as follows, to-wit:

Beginning at a point in the east and west center line of Section 11, Township 12 North, Range & East, M. D. B. & M., which point of beginning lies 169 feet west of the east † corner of said Section 11; thence, in a southeasterly direction across the northeast corner of the NE's of the SE's of said Section 11 and the NW1 of the SW1 of Section 12 of said township and range a distance of SAS feet were or less to the said township and range a distance of SAS feet were or less to the said township and range a distance of SAS feet were or less to the said township and range a distance of SAS feet were or less to the said township and range a distance of SAS feet were or less to the said township and range a distance of SAS feet were or less to the said township and range a distance of SAS feet were or less to the said township and range a distance of SAS feet were or less to the said township and range a distance of SAS feet were or less to the said township and range a distance of SAS feet were or less to the said township and range a distance of SAS feet were or less to the said township and range a distance of SAS feet were or less to the said township and range a distance of SAS feet were or less to the said township and range a distance of SAS feet were or less to the said township and the said township tance of 543 feet, more or less, to a point which lies 19.5 feet west of the west mar in of the Lincoln-Fruitvale county road and 196 feet south of the east west margin of the Lincoln-Fruitvale county road and 196 feet south of the east and west center line of said Section 12; thence, running south parallel to the west margin of said county road a distance of 167 feet, more or less; thence, running in a southwesterly direction in the NW of the SW of said Section 12 and the NE of the SE of said Section 11, a distance of 14.8 feet, more or less, to a terminal point in the west line of the NE of the SE of said Section 11, which terminal point lies 350 feet north the south line of the NE of the SE of said Section 11. Containing 1.2 acres, more or less.

ENGINEER C.E. NO.

3242

EM Ck. J. D.T.